Woolmarket Professional Plaza 13061 Shriners Blvd., Suite C Biloxi, Mississippi 39532 Office (228) 392-1638 Fax (228) 392-1679 Cell (228) 860-8161 dennis@dsaeng.net

August 8, 2024

Mississippi Office Of Pollution Control Municipal Permit Compliance Section 515 E Amite St. Jackson, MS 39201

Re:

Legacy Medical Park Subdivision (9 lots)

City of Gautier

COE No. SAM-2023-00513-KPJ

WQC No. WQC

Gentlemen:

Submitted herewith is one (1) set of drainage construction plans for the above referenced consisting of the Erosion Control, Drainage and Detention Basin Details which includes the Storm Water Pollution Prevention Plan and Lot Maintenance Plan along with the post-construction elevations, grades and construction details. Also enclosed is the "Large Construction Notice of Intent (LCNOI)" for the Storm Water NPDES permit for your review and concurrence. A copy of the 'Will Serve' letter from the City of Gautier and OPC Information Form wastewater approval is available if needed.

Thank you for your assistance and please let us know if you have any questions or if any additional information is needed.

Yours very truly,

Dennis Stieffel, P.E.

President

Enc.

896-3.wpd



MISSISSIPPI DEPARTMENT OF ENVIRONMENTAL QUALITY (MDEQ) Large Construction Storm Water General Permit NPDES Permit MSR10

LARGE CONSTRUCTION FORMS PACKAGE

• LARGE CONSTRUCTION NOTICE OF INTENT (LCNOI) FORM	2
PRIME CONTRACTOR CERTIFICATION FORM	7
REGISTRATION FORM FOR RESIDENTIAL LOT COVERAGE	8
SITE INSPECTION AND CERTIFICATION FORM	12
MAJOR MODIFICATION FORM	13
REQUEST FOR TRANSFER OF PERMIT, GENERAL PERMIT COVERAGE AND/OR NAME CHANGE	GE 14
• INSPECTION SUSPENSION FORM	16
REQUEST FOR TERMINATION OF COVERAGE	17

These standard forms are used to apply for permit coverage under the Large Construction Storm Water General Permit and for submittals and record keeping required by permit conditions after coverage has been granted. The forms are on our website at www.deq.state.ms.us/MDEQ.nsf/page/epd_epdgeneral. Required information can be completed on screen, printed and signed.

Revised: 12/06/16

AI: 86993 MSR109356



Rec'd via email: 08/08/2024

LARGE CONSTRUCTION NOTICE OF INTENT (LCNOI) FOR COVERAGE UNDER THE LARGE CONSTRUCTION STORM WATER GENERAL NPDES PERMIT

INSTRUCTIONS

The Large Construction Notice of Intent (LCNOI) is for coverage under the Large Construction General Permit for land disturbing activities of five (5) acres or greater; or for land disturbing activities, which are part of a larger common plan of development or sale that are initially less than five (5) acres but will ultimately disturb five (5) or more acres. Applicant must be the owner or operator. For construction activities, the operator is typically the prime contractor. The owner(s) of the property and the prime contractor associated with regulated construction activity on the property have joint and severable responsibility for compliance with the Large Construction Storm Water General Permit MSR10.

If the company seeking coverage is a corporation, a limited liability company, a partnership, or a business trust, attach proof of its registration with the Mississippi Secretary of State and/or its Certificate of Good Standing. This registration or Certificate of Good Standing must be dated within twelve (12) months of the date of the submittal of this coverage form. Eoverage will be issued in the company name as it is registered with the Mississippi Secretary of State.

Completed LCNOIs should be filed at least thirty (30) days prior to the commencement of construction. Discharge of storm water from large construction activities without written notification of coverage is a violation of state law.

Submittals with this LCNOI must include:

- A site-specific Storm Water Pollution Prevention Plan (SWPPP) developed in accordance with ACT5 of the General Permit
- A detailed site-specific scaled drawing showing the property layout and the features outlined in ACT5 of the General Permit
- A United States Geological Survey (USGS) quadrangle map or photocopy, extending at least one-half mile beyond the facility property boundaries with the site location and outfalls outlined or highlighted. The name of the quadrangle map must be shown on all copies. Quadrangle maps can be obtained from the MDEQ, Office of Geology at 601-961-5523.

Additional submittals may include the following, if applicable:

- Appropriate Section 404 documentation from U.S. Army Corps of Engineers
- Appropriate documentation concerning future disposal of sanitary sewage and sewage collection system construction
- Appropriate documentation from the MDEQ Office of Land & Water concerning dam construction and low flow requirements
- Approval from County Utility Authority in Hancock, Harrison, Jackson, Pearl River and Stone Counties

ALL QUESTIONS MUST BE ANSWERED (Answer "NA" if the question is not applicable)

(NUMBER TO BE ASSIGNED BY STATE)

APPLICANT IS THE:					
	OWNER CON	TACT INFORMA	ΓΙΟΝ		
OWNER CONTACT PERSON	I:				
OWNER COMPANY LEGAL					
OWNER STREET OR P.O. BO	OX:				
OWNER CITY:		STATE:		ZIP:	
OWNER PHONE #: ()_		OWNER EMAIL:			
	IME CONTRACTO				
PRIME CONTRACTOR CON	TACT PERSON:				
PRIME CONTRACTOR COM					
PRIME CONTRACTOR STRI					
PRIME CONTRACTOR CITY					
PRIME CONTRACTOR DUO	NE #: ()	PRIME CONTRACT	OR EMAIL:		
I MINIE CONTRACTOR PHO		TIME CONTINUE			
I KIVIE CONTRACTOR PHO					
1 KIVIE CONTRACTOR PHO		ITE INFORMATI			
FACILITY SITE NAME:	FACILITY S	ITE INFORMATI	ON		
	FACILITY S f the physical address is no	ITE INFORMATION OF A VAI	ON		ear projects
FACILITY SITE NAME: FACILITY SITE ADDRESS (I indicate the beginning of the proj	FACILITY S f the physical address is no ect and identify all countie	ITE INFORMATION of available, please indices the project traverses.)	ON ate the nearest nar	med road. For line	1 3
FACILITY SITE NAME: FACILITY SITE ADDRESS (I	FACILITY S f the physical address is no ect and identify all countie	ITE INFORMATION of available, please indices the project traverses.)	ON ate the nearest nar	med road. For line	1 3
FACILITY SITE NAME: FACILITY SITE ADDRESS (I indicate the beginning of the proj STREET: CITY:	FACILITY S f the physical address is no ect and identify all countie STATE:	ot available, please indices the project traverses.) COUNTY	ON ate the nearest nar	med road. For line	
FACILITY SITE NAME: FACILITY SITE ADDRESS (I indicate the beginning of the proj STREET: CITY: FACILITY SITE TRIBAL LA	f the physical address is no ect and identify all countie STATE: ND ID (N/A If not application)	ot available, please indices the project traverses.) COUNTY	ON ate the nearest nar	med road. For line	
FACILITY SITE NAME: FACILITY SITE ADDRESS (I indicate the beginning of the project of the	FACILITY S f the physical address is no ect and identify all countie STATE: ND ID (N/A If not application of the physical address is not ect and identify all counties) STATE: ND ID (N/A If not application of the physical address) E (GPS (Please GPS Project En	ot available, please indices the project traverses.) COUNTY able): LONGITUDE:	ON ate the nearest name of the nearest name o	zip:second	ls
FACILITY SITE NAME: FACILITY SITE ADDRESS (I indicate the beginning of the proj STREET: CITY: FACILITY SITE TRIBAL LAILATITUDE: degrees	FACILITY S f the physical address is no ect and identify all countie STATE: ND ID (N/A If not application of the physical address is not ect and identify all counties) STATE: ND ID (N/A If not application of the physical address) E (GPS (Please GPS Project En	ot available, please indices the project traverses.) COUNTY able): LONGITUDE:	ON ate the nearest name of the nearest name o	zip:second	ls
FACILITY SITE NAME: FACILITY SITE ADDRESS (I indicate the beginning of the project of the	FACILITY S f the physical address is no ect and identify all countie STATE: ND ID (N/A If not applicate in the seconds) E (GPS (Please GPS Project Enter in the seconds) ILL BE DISTURBED 1:	ot available, please indices the project traverses.) COUNTY able): LONGITUDE: trance/Start Point) or Map I	ON ate the nearest name of the nearest name o	zip:second	is
FACILITY SITE NAME: FACILITY SITE ADDRESS (I indicate the beginning of the project of the	FACILITY S f the physical address is no ect and identify all countie STATE: ND ID (N/A If not applicate in the seconds) E (GPS (Please GPS Project Enter it is a common PLAN OF It is a common PLAN	ITE INFORMATION AVAILABLE OF AV	ON ate the nearest name of the nearest name o	ZIP:second	ls NO
FACILITY SITE NAME: FACILITY SITE ADDRESS (I indicate the beginning of the project of the	FACILITY S f the physical address is no ect and identify all countie STATE:ND ID (N/A If not applicated in the seconds) E (GPS (Please GPS Project Enterpolic ILL BE DISTURBED 1:R COMMON PLAN OF DIAGE NUMBER: MSR10_	ot available, please indices the project traverses.) COUNTY able):trance/Start Point) or Map I DEVELOPMENT? EVELOPMENT:	ON ate the nearest name of the nearest name o	ZIP:second	ls NO
FACILITY SITE NAME: FACILITY SITE ADDRESS (I indicate the beginning of the project of the	FACILITY S f the physical address is no ect and identify all countie STATE: ND ID (N/A If not application in the seconds) E (GPS (Please GPS Project Entitle BE DISTURBED 1:R COMMON PLAN OF DIAGE NUMBER: MSR10_ ON PROJECT START D	ot available, please indices the project traverses.) COUNTY able): trance/Start Point) or Map I DEVELOPMENT? EVELOPMENT: ATE:	ON ate the nearest name of the nearest name o	ZIP:second	NO [
FACILITY SITE NAME: FACILITY SITE ADDRESS (I indicate the beginning of the project of the	FACILITY S f the physical address is no ect and identify all countie STATE: ND ID (N/A If not applicated in the physical address is not ect and identify all counties and identify all counties is seconds. E (GPS (Please GPS Project En ILL BE DISTURBED 1: R COMMON PLAN OF DIAGE NUMBER: MSR10 ON PROJECT START DON PROJECT END DATE.	ITE INFORMATION AND ADDRESS TO A AVAILABLE SET TO A TO	on ate the nearest nar	TIP: TIP: TIP: TYPY-MM-DD TYPY-MM-DD	NO E

NEAREST NAMED RECEIVING STREAM:		
IS RECEIVING STREAM ON MISSISSIPPI'S 303(d) LIST OF IMPAIRED WATER BODIES? (The 303(d) list of impaired waters and TMDL stream segments may be found on M http://www.deq.state.ms.us/MDEQ.nsf/page/TWB_Total_Maximum_Daily_Load_Section)	YES□ DEQ's web site:	NO□
HAS A TMDL BEEN ESTABLISHED FOR THE RECEIVING STREAM SEGMENT?	YES□	$_{ m NO}\square$
ARE THERE RECREATIONAL STREAMS, PRIVATE/PUBLIC PONDS OR LAKES WITHIN ½ MILE DOWNSTREAM OF PROJECT BOUNDRY THAT MAY BE IMPACTED ACTIVITY?	YES□ BY THE CONS	NO□ TRUCTION
EXISTING DATA DESCRIBING THE SOIL (for linear projects please describe in SWPPP):		
WILL FLOCCULANTS BE USED TO TREAT TURBIDITY IN STORM WATER?	YES□	NO□
IF YES, INDICATE THE TYPE OF FLOCCULANT. □ ANIONIC POLYACRYL □ OTHER	IMIDE (PAM)	
IF YES, DOES THE SWPPP DESCRIBE THE METHOD OF INTRODUCTION, THE LOCATION OF WHERE FLOCCULATED MATERIAL WILL SETTLE?	ATION OF INTRO YES □	ODUCTION NO □

¹Acreage for subdivision development includes areas disturbed by construction of roads, utilities and drainage. Additionally, a housesite of at least 10,000 ft² per lot (entire lot, if smaller) shall be included in calculating acreage disturbed.

DOCUMENTATION OF COMPLIANCE WITH OTHER REGULATIONS/REQUIREMENTS COVERAGE UNDER THIS PERMIT WILL NOT BE GRANTED UNTIL ALL OTHER REQUIRED MDEQ PERMITS AND APPROVALS ARE SATISFACTORILY ADDRESSED

IS LCNOI FOR A FACILITY THAT WILL REQUIRE OTHER PERMITS?	YES □	NO □
IF YES, CHECK ALL THAT APPLY: \Box AIR \Box HAZARDOUS WASTE	□ PRETREATMEN	NT
\square WATER STATE OPERATING \square INDIVIDUAL NPDES	□ OTHER:	
IS THE PROJECT REROUTING, FILLING OR CROSSING A WATER CONVEYANC OF ANY KIND? (If yes, contact the U.S. Army Corps of Engineers' Regulatory Branch for		NO □ nents.)
IF THE PROJECT REQUIRES A CORPS OF ENGINEER SECTION 404 PERMIT, PR DOCUMENTATION THAT:	OVIDE APPROPRIAT	ГЕ
• The project has been approved by individual permit, or		
The work will be covered by a nationwide permit and NO NOTIFICATION to the Control of the C	Corps is required, or	
• The work will be covered by a nationwide or general permit and NOTIFICATION	to the Corps is require	d
IS A LAKE REQUIRING THE CONSTRUCTION OF A DAM BEING PROPOSED? (If yes, provide appropriate approval documentation from MDEQ Office of Land and Wa	YES □ ater, Dam Safety.)	NO □
IF THE PROJECT IS A SUBDIVISION OR A COMMERCIAL DEVELOPMENT, HOW BE DISPOSED? Check one of the following and attach the pertinent documents.	V WILL SANITARY S	EWAGE
Existing Municipal or Commercial System. Please attach plans and specifications f associated "Information Regarding Proposed Wastewater Projects" form or approve Hancock, Harrison, Jackson, Pearl River and Stone Counties. If the plans and specification of LCNOI submittal, MDEQ will accept written acknowledgement from official(s) r collection and treatment that the flows generated from the proposed project can and properly. The letter must include the estimated flow.	val from County Utility A ons can not be provided responsible for wastewa	Authority in d at the time iter
Collection and Treatment System will be Constructed. Please attach a copy of the copermit from MDEQ or indicate the date the application was submitted to MDEQ (I	over of the NPDES disc Date:	charge)
☐ Individual Onsite Wastewater Disposal Systems for Subdivisions Less than 35 Lots. of General Acceptance from the Mississippi State Department of Health or certifica engineer that the platted lots should support individual onsite wastewater disposal states.	tion from a registered	f the Letter professional
☐ Individual Onsite Wastewater Disposal Systems for Subdivisions Greater than 35 L feasibility of installing a central sewage collection and treatment system must be ma response from MDEQ concerning the feasibility study must be attached. If a centra is not feasible, then please attach a copy of the Letter of General Acceptance from the certification from a registered professional engineer that the platted lots should sup disposal systems.	nde by MDEQ. A copy al collection and wastev he State Department of	of the vater system f Health or
INDICATE ANY LOCAL STORM WATER ORDINANCE WITH WHICH THE PROJE	ECT MUST COMPLY:	:

I certify under penalty of law that this document and all attachments were prepared under my direction or supervision in accordance with a system designed to assure that qualified personnel properly gathered and evaluated the information submitted. Based on my inquiry of the person or persons who manage the system, or those persons directly responsible for gathering the information, the information submitted is, to the best of my knowledge and belief, true, accurate and complete. I am award that there are significant penalties for submitting false information, including the possibility of fine and imprisonment for knowing violations.

Signature of Applicant¹ (owner or prime contractor)

8/7/2024

Member

Date Signed

Dr. Satjit Adlakha

Title

Printed Name¹

¹This application shall be signed as follows:

• For a corporation, by a responsible corporate officer.

• For a partnership, by a general partner.

• For a sole proprietorship, by the proprietor.

For a municipal, state or other public facility, by principal executive officer, mayor, or ranking elected official

Please submit the LCNOI form to:

Chief, Environmental Permits Division

MS Department of Environmental Quality, Office of Pollution Control

P.O. Box 2261

Jackson, Mississippi 39225

PRIME CONTRACTOR CERTIFICATION

LARGE CONSTRUCTION GENERAL PERMIT

Coverage No. MSR10 ___ _ _ **County**

(Fill in your Certificate of Coverage Number and County)



By completing and submitting this form to MDEQ, the prime contractor is certifying that (1) they have operational control over the erosion and sediment control specifications (including the ability to make modifications to such specifications) or (2) they have day-to-day operational control of those activities at the site necessary to ensure compliance with the SWPPP and applicable permit conditions.

The owner(s) of the property and the prime contractor associated with regulated construction activity on the property have joint and severable responsibility for compliance with the permit. Notwithstanding any permit condition to the contrary, the coverage recipient and any person who causes pollution of waters of the state or places waste in a location where they are likely to cause pollution of any waters of the state shall remain responsible under applicable federal and state laws and regulations and applicable permits.

PRIME CONTRACTOR INFORMATION

PRIME CONTRACTOR CONTACT PERSON:	PHONE NUMBER: ()
PRIME CONTRACTOR COMPANY:	
PRIME CONTRACTOR STREET (P.O. BOX):	
PRIME CONTRACTOR CITY:	STATE: ZIP:
E-MAIL ADDRESS:	
	R INFORMATION
OWNER CONTACT PERSON:	PHONE NUMBER: ()
OWNER COMPANY NAME:	
PROJEC	CT INFORMATION
PROJECT NAME:	
DESCRIPTION OF CONSTRUCTION ACTIVITY:	
PHYSICAL SITE ADDRESS (If the physical address is indicate the beginning of the project and identify all cour	not available indicate the nearest named road. For linear projects, nties the project traverses.)
STREET:	
	COUNTY:
permit. I further certify under penalty of law that this docume accordance with a system designed to assure that qualified per my inquiry of the person or persons who manage the system, or	Il comply with all the requirements in the above referenced general NPDES ent and all attachments were prepared under my direction or supervision in sonnel properly gathered and evaluated the information submitted. Based on r those persons directly responsible for gathering the information, the ef, true, accurate and complete. I am aware that there are significant sility of fine and imprisonment for knowing violations.
Prime Contractor Signature ¹	Date Signed
Printed Name ¹	Title

¹This application shall be signed as follows:

- application shall be signed as follows:
 For a corporation, by a responsible corporate officer.
 For a partnership, by a general partner.
 For a sole proprietorship, by the proprietor.
 For a municipal, state or other public facility, by principal executive officer, mayor, or ranking elected official.

This Prime Contractors Certification form shall be submitted to:

Chief, Environmental Permits Division MS Department of Environmental Quality, Office of Pollution Control P.O. Box 2261 Jackson, Mississippi 39225

Revised: 10/25/16

Keep a Copy at the Construction Site and Also Submit this Page to:
Chief, Environmental Permits Division
MS Department of Environmental Quality, Office of Pollution Control
P.O. Box 2261
Jackson, Mississippi 39225-2261

Registration Form for Residential Lot Coverage under Mississippi's Large Construction Storm Water General Permit INSTRUCTIONS



Coverage recipients for residential subdivision construction that do not retain responsibility for permit compliance for individual lots are to furnish this Registration to buyers of individual lots at the time of purchase. In addition, the attached Requirements for Individual Lots in Residential Subdivisions, the Site Inspection and Certification Form and the Large Construction Storm Water General Permit shall also be given to buyers of individual lots at the time of purchase. This form is providing notification to buyers of lots in residential developments, that being part of a "larger common plan of development or sale," coverage is required under Mississippi's Large Construction Storm Water General Permit. To comply with the permit, the Registration Form must be submitted to MDEQ at the address listed above and a Storm Water Pollution Prevention Plan (SWPPP) must be developed and implemented to reduce pollutants in storm water discharges during construction activity. The SWPPP is not required to be submitted to MDEQ. A copy of the SWPPP and Registration Form must be kept at the construction site or locally available (i.e., able to be produced within an hour of being requested by a state or local inspector). See the following attachments for information on SWPPP development. In addition, a copy of the completed Registration Form(s) must be retained by the developer and submitted to the MDEQ when requesting termination of permit coverage. If the buyer or homebuilder sells the lot before a house is built, they must provide this form to the new owner. All questions must be answered. Answer "NA" if the question is not applicable. For further information, contact MDEQ at 601/961-5171 or access our website address: www.deq.state.ms.us/MDEQ.nsf/page/epd_epdgeneral.

ORGINAL COVERAGE RECIPIENT NAME:	BUYER / HOMEBUILDER:
COMPANY NAME:	COMPANY NAME (IF APPROPRIATE):
STREET OR P.O. BOX:	STREET OR P.O. BOX:
CITY: STATE: ZIP:	CITY: STATE: ZIP:
PHONE # (INCLUDE AREA CODE):	BUYER PHONE # (INCLUDE AREA CODE):
RESIDENTIAL SUBDIVISON NAME:	
LARGE CONSTRUCTION STORM WATER PERMIT C	COVERAGE NUMBER: MSR10:
LOT NUMBER(s) (attach an additional sheet if necessary)	:LOT SIZE(s):
PHYSICAL SITE ADDRESS (IF NOT AVAILABLE IND	ICATE THE NEAREST NAMED ROAD):
STREET:	
CITY: COUNT	ΓΥ: ZIP:
designed to assure that qualified personnel properly gathered and evaluate persons who manage the system, or those persons directly responsible for knowledge and belief, true, accurate and complete. I am aware that ther possibility of fine and imprisonment for knowing violations. As a buyer	re prepared under my direction or supervision in accordance with a system ated the information submitted. Based on my inquiry of the persons or or gathering the information, the information submitted is, to the best of my re are significant penalties for submitting false information, including the r / homebuilder, I further certify that I have read and understand the terms and rmit and that I am responsible for installing and maintaining the appropriate
Original Coverage Recipient Signature ¹	Date Signed
Printed Name	Title
Buyer / Homebuilder Signature ¹	Date Signed
Printed Name	Title

REQUIREMENTS FOR LOTS IN RESIDENTIAL SUBDIVISION WHICH ARE COVERED BY THE LARGE CONSTRUCTION STORM WATER GENERAL PERMIT

As a homebuilder on a lot that is part of a regulated subdivision, you are also regulated under the State's storm water regulations and are required to take steps to keep soil and sediment from leaving the lot. When rain falls on exposed soil it can wash away valuable topsoil. It also carries sediment, nutrients and other pollutants into streets, gutters and ditches, where it then travels to lakes, rivers, streams or wetlands. Polluted runoff can cause excessive growth of aquatic weeds and algae and reduce recreational opportunities such as swimming and fishing. Sediment laden runoff can also destroy fish habitat reducing productive fishing opportunities. In addition, sediment-laden runoff can also clog pipes, ditches, streams and basins resulting in increased flooding and maintenance cost. Therefore, the homebuilder is required to minimize off-site damage from soil erosion, sediment leaving the construction site, and poor "housekeeping" practices. This requirement must be accomplished by developing and implementing a Storm Water Pollution Prevention Plan (SWPPP). Some examples of individual lot SWPPPs are attached for your convenience. Sketch the controls on a copy of your site plan. Narrative notes on the site plan may also be used in addition to the erosion control symbols.

In developing and implementing the SWPPP, controls must be used from each control group (vegetative, structural, housekeeping) to prevent erosion and sediment and other pollutants from leaving the site. Commonly used controls include:

Vegetative Controls

Temporary vegetation includes annual grasses that sprout quickly such as annual rye, browntop millet, oats, and winter wheat. These grow quickly with little care and can protect the soil from rainfall and act as a filter. They will not provide permanent cover. Permanent cover must be established as indicated below. When a disturbed area will be left undisturbed for fourteen (14) days or more, the appropriate temporary or permanent vegetative practices shall be implemented immediately.

Mulching is the placement of hay grass, woodchips, straw, or synthetic material on the soil to provide temporary cover to protect the soil from rain. Mulching may be the only option during the winter when seeding or sodding is not possible. Mulch must stay in place to be effective. Netting, stakes or chemical binders are used to anchor some types of mulch. Be sure to reinstall washed-out mulch and anchor if necessary until permanent cover is established.

Permanent stabilization is the establishment of a permanent vegetative cover on disturbed areas using either sod, perennial seed, trees or shrubs. When a disturbed area will be left undisturbed for fourteen (14) days or more, the appropriate temporary or permanent vegetative practices shall be implemented immediately. Silt fences, and other temporary measures must be removed following permanent stabilization.

Vegetative buffer zones are undisturbed or planted vegetated areas that are between construction activities and water bodies.

Structural Controls

Silt fences are temporary sediment barriers made of filter fabric buried at the bottom, stretched, and supported by stakes. The silt fence slows runoff and allows it to puddle or pond, so soil and sediment can settle out before leaving the site. The bottom eight to twelve inches of fence must either be sliced in or buried in a trench about four to six inches deep by four to six inches wide. **Silt fences that are not buried are improperly installed. They have no useful function, are a waste of money, and may result in enforcement action**. Stakes must be on the downstream side of the fence and spaced about 3 feet apart. Silt fence must not be installed across streams, ditches, waterways, or other concentrated flow areas. Place fences on the contour or perpendicular to the slope of the hill so that water and sediment will pond behind the fence. **Turn ends uphill** to prevent water going around the end. Install on the downslope, downhill, downstream, or low side of your lot. Keep the fence/barrier in place until grass is established.

Slope drains are piping or lined channels that carry storm water downslope without erosion. A good example would be a downspout extender. Extenders may be used to protect temporarily stabilized areas from roof runoff. Extenders can direct water from roof gutters to paved or grassed areas. Remove extenders following permanent stabilization.

Construction entrance/exits are stone stabilized site entrances which reduce sediment tracked onto public roads. Apply gravel or crushed rock to the driveway area and restrict traffic to this one route. Use 3 to 6 inch gravel over a geotextile fabric. At the end of each day sweep or scrape up any soil tracked onto the street. Limit "standard" vehicle access (including workers' vehicles) to only streets and roads, keep vehicles off of future yard areas; limit tracking of mud onto streets by requiring any required vehicles to use designated access drives. Streets are conduits for storm water, it is important to keep mud and sediment off the streets.

Stockpiles of sand or soil should be covered with plastic or tarps at the end of each workday, or surrounded with silt fence or haybales. Do not locate a stockpile near a street, storm drain inlet, or ditch.

Erosion control blankets or mats are machine-produced mats of straw or other fibers held together with netting that provide temporary or permanent stabilization in critical areas, such as slopes or channels, so that vegetation may be established.

Storm Drain Inlets on the lot must be protected by surrounding or covering with a filter material until final stabilization has been achieved.

Additional Controls: The above controls are the more common practices used at small construction sites. There are a number of other controls, techniques and manufactured product available. A few examples include hydro seeding, diversion berms, silt dikes and fiber logs. Even something as simple as a tarp or plastic may provide temporary cover for small exposed areas. You may wish to contact an erosion and sediment control specialist, local building official, or MDEQ for further information. In addition, MDEQ has several guidance manuals that may be of assistance and the internet has abundant guidance on construction BMPs.

Housekeeping Controls: Pollutants that may enter storm water from construction sites because of poor housekeeping include oils, grease, paints, gasoline, solvents, litter, debris, and sanitary waste. Good housekeeping practices include:

- Frequent cleaning of trash and debris, providing waste receptacles at convenient locations and providing regular collection of waste;
- Directing concrete trucks to the subdivision's designated wash-off area(s) or back to the Ready-Mix facility;
- Providing protected storage areas for chemicals, paints, solvents, fertilizers, and other potentially toxic materials; and
- Providing adequately maintained sanitary facilities.

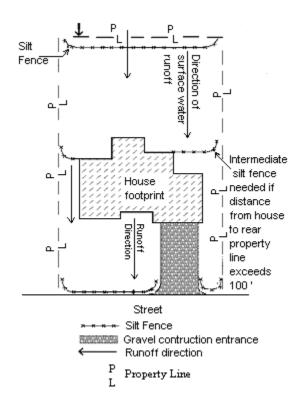
In addition, you should be aware that State air regulations prohibit the open burning of residential solid waste.

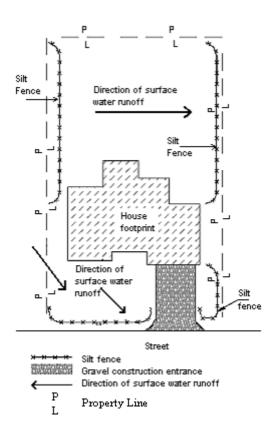
Inspection Requirements. Homebuilders shall inspect all erosion controls as often as is necessary, but no less than weekly, to ensure that appropriate erosion and sediment controls have been properly constructed and maintained to prevent erosion and sediment from leaving the site and determine if additional or alternative control measures are required. The inspection results shall be recorded on the Site Inspection and Certification Form contained in the Large Construction Forms Package. MDEQ strongly recommends that homebuilders perform "walk through" inspections daily. It is a responsibility of the homebuilder to install additional and/or alternative erosion and sediment controls when existing controls prove to be ineffective in preventing sediment from leaving the site.

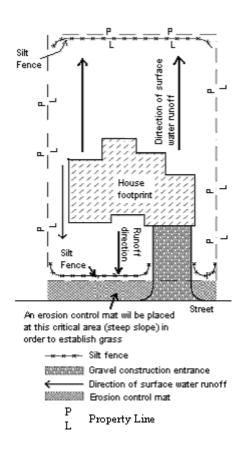
Retention of Records. All records, reports, forms and information resulting from activities required by this permit shall be retained for a period of at least three years from the date of the document origin.

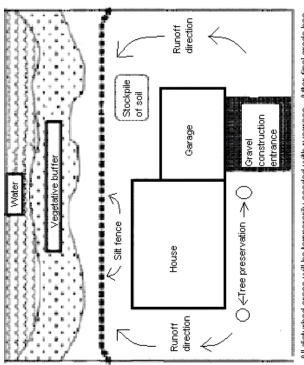
Duty to Comply. Lot owners must comply with the applicable permit conditions. See Activities 3, 5, 6, 7, 10 and 11 in the Large Construction Storm Water General Permit for applicable conditions. Any noncompliance with the applicable permit conditions and aforementioned conditions including sediment leaving the lot constitutes a violation of the Mississippi Water Pollution Control Law and is grounds for enforcement action. It shall not be an acceptable defense that controls were not installed because subsequent activities would require their replacement or cause their destruction.

EXAMPLE INDIVIDUAL LOT EROSION AND SEDIMENT CONTROL PLANS









All disturbed areas will be temporarily seeded with ryegrass. After final grade has been reached, all disturbed areas will be sodded with bermuda grass.

Keep a Copy Available at the Permitted Facility or Locally Available Submit the Inspection Reports <u>Only if Requested</u> by the Mississippi Department of Environmental Quality (MDEQ)

LARGE CONSTRUCTION GENERAL PERMIT SITE INSPECTION AND CERTIFICATION FORM COVERAGE NUMBER (MSR10 __ _ _ _ _)



INSTRUCTIONS

Results of construction storm water inspections required by ACT6 of this permit shall be recorded on this report form and kept with the Storm Water Pollution Prevention Plan (SWPPP) in accordance with the inspection documentation provisions of ACT9 of the this permit. Inspections shall be performed at least weekly for a minimum of four inspections per month. The coverage number must be listed at the top of all Inspection and Certification Forms.

	CO	VERAGE RECIPIENT IN	FORMATION	
OWNER/PRIME CON	NTRATOR NAME:			
		DDRESS:		
				ZIP:
)
DATE	TIME	NSPECTION DOCUMEN' ANY DEFICIENCIES?	<u> TATION</u>	
(mo/day/yr)	(hr:min AM/PM)	(CHECK IF YES)	INSPE	ECTOR(S)
Deficiencies Noted Du	ring any Inspection (give	date(s); attach additional she	ets if necessary):	
Corrective Action Take	en or Planned (give date(s); attach additional sheets if r	necessary):	
maintained, except for thos	e deficiencies noted above, in		Pollution Prevention Plan (SWI	ent controls have been implemented and PPP) and sound engineering practices as
qualified personnel properly information submitted is, to	gather and evaluate the information	ation submitted. Based on my inquid belief, true, accurate and complete	ry of the person or persons resp	ance with a system designed to assure that onsible for gathering the information, the significant penalties for submitting false
Authorized Signature			Date	

Printed Name

Title

Revised: 12/10/16

MAJOR MODIFICATION FORM FOR LARGE CONSTRUCTION GENERAL PERMIT Coverage No. MSR10 __ _ _ County ____



INSTRUCTIONS

(check all that apply). This	form should be submitted with a r	nodified Storm	quality at least 30 days in advance of the following Water Pollution Prevention Plan (SWPPP), upday collection and treatment information, as appropriate the second collection and treatment information.	ted USGS
SWPPP details have	been developed and are ready for I	MDEQ review fo	or subsequent phases of an existing, covered projec	ct.
"Footprint" identifie	ed in the original LCNOI is propose	ed to be enlarged	•	
of new phases of existing sub- Coverage recipients are auth phases, under the conditions of such as changes of erosion and	divisions must apply for separate p orized to discharge storm water a of the General Permit, only upon re	permit coverage ssociated with p ceipt of written a accordance wit	Large Construction General Permit. A different through the submittal of a new complete LCNOl proposed expansions of existing subdivisions or submittation of approval by MDEQ. All other mode the ACT6, S-1 (6) and S-2 (7) of the General Permit ficate "N/A" where not applicable)	I package. ubsequent lifications,
	COVERAGE REC			
COVERAGE RECIPIENT C			TEL#()	
			E-MAIL:	
	PROJEC'.	Γ INFORMA	TION	
CITY:				
	ГО BE DISTURBED:		TOTAL PROJECT ACREAGE:	
with a system designed to a inquiry of the person or pe- information submitted is, to	ssure that qualified personnel pro- rsons who manage the system, of the best of my knowledge and b	operly gathered or those persons elief, true, accu	repared under my direction or supervision in ac and evaluated the information submitted. Bases directly responsible for gathering the informa- rate and complete. I am aware that there are so d imprisonment for knowing violations.	ed on my ation, the
Signature (must be signed by	coverage recipient)	_	Date	
Printed Name		-	Title	
Please submit this form to:	Chief, Environmental Permits I MS Department of Environmer P.O. Box 2261		of Pollution Control	

Jackson, Mississippi 39225

Revised: 12/12/16

Environmental Permits for Industrial Facilities Request for Transfer of Permit, General Permit Coverage and/or Name Change

Instructions: For Ownership Change-Complete all Items on Page 1 (except Item VIII) and Page 2 (reverse side). For Name Change Only-Complete Items I, II, V, VI, VII, VIII, and Page 2 (reverse side).

Note-This form should be submitted to MDEQ when a transferal date is finalized but prior to the actual transfer.

Item I.		Item II.	
Facility Name:		Responsible official after transfer or name change:	
Location: (Do Not Use P.O. Box)		Name:	
Street:		Title:	
City: State: MS Zip:		Mailing Address:	
County:		Street/P.O. Box:	
Telephone: ()		City: State: Zip:	
		Telephone ()	
Item III.		Item IV.	
Previous Permittee ¹ :		New Permittee ¹ :	
Mailing Address:		Mailing Address:	
Street/P.O. Box:		Street/P.O. Box:	
City: State: Zip:		City: State: Zip:	
Telephone: ()		Telephone: ()	
Item V.		Item VI.	
Industrial Activity SIC Code:		Will Facility Operations Change? Yes No	
Brief Description:		If yes, the appropriate applications and permits may require modification	n prior
		to change.	•
Item VII.		Item VIII.	
Will Facility Name Change? Yes No		Signature for Name Change	
If Yes, Provide New Name for Permit Coverage.		Print Name:	
New Name:		Authorized Signature ² :	
		Title: Date:	
Item IX. We the undersigned request transfer of permit(s) an	d/or permit co	avaraga(s) listed on the backside of this form	
we the undersigned request transfer of permit(s) and	u/or permit et	verage(s) listed on the backside of this form.	
From:			
To:		Acquisition Date:	
Board it has the financial resources and operational expertis this document. By signature below, the previous permittee	e and 3) agrees is requesting the y written notifi	quirements of the permit(s), 2) the applicant can demonstrate to the F to accept responsibility and liability for the permit(s) listed on the bat the permit(s) and/or permit coverage(s) be transferred to the recipication from the Office of Pollution Control (OPC). The OPC may replication of the recipient.	ack of oient.
Print New Permittee ¹ Name		Print Previous Permittee ¹ Name	_
New Authorized Signature ²		Previous Authorized Signature ²	_
Title	Date	Title Date	
¹ A Permittee is a company or individual that has been issued an ² Authorized Signature must be owner or in the case of a corporal 11 Miss, Admin, Code Pt. 6. Ch. 1.		or coverage under a general permit. officer as defined in Regulations 11 Miss. Admin. Code Pt. 2, Ch. 2. and	

Page 1 of 2 DECEMBER 2016

Mississippi Department of Environmental Quality/Office of Pollution Control P.O. Box 2261 Jackson, Mississippi 39225

(601) 961-5171

Item X. Storm Water	Item XI. Hazardous Waste ID Number
	TIGHT AT. TTAZATUOUS WASIC ID INUHUCI
(Check One) A Storm Water Pollution Prevention Plan (SWPPP) is not required for the site.	EPA ID No(Check One)
The recipient certifies that they have received a copy of the Office of Pollution Control approved SWPPP from the original owner.	An EPA Hazardous Waste ID Number is not required for the site.
The recipient is submitting a new SWPPP, which is attached to this form.	The site's EPA ID Number is listed above and a Notification of Regulated Waste Activity Form is attached.
A copy of the SWPPP cannot be obtained from the original owner.	
Item XII. Permit(s) and/or C	Coverage(s) to be Transferred
Permit Type:	Permit Type:
Permit/Coverage No.:	Permit/Coverage No.:
Permit Issuance Date:	Permit Issuance Date:
Date of General Permit Coverage:	Date of General Permit Coverage:
Permit Expiration Date:	Permit Expiration Date:
Permit Type:	Permit Type:
Permit/Coverage No.:	Permit/Coverage No.:
Permit Issuance Date:	Permit Issuance Date:
Date of General Permit Coverage:	Date of General Permit Coverage:
Permit Expiration Date:	Permit Expiration Date:
Permit Type:	Permit Type:
Permit/Coverage No.:	Permit/Coverage No.:
Permit Issuance Date:	Permit Issuance Date:
Date of General Permit Coverage:	Date of General Permit Coverage:
Permit Expiration Date:	Permit Expiration Date:
Permit Type:	OTHER INFORMATION:
Permit/Coverage No.:	
Permit Issuance Date:	
Date of General Permit Coverage:	
Permit Expiration Date:	
Daga	2 of 2 DECEMBER 2016

INSPECTION SUSPENSION FORM

UNDER LARGE CONSTRUCTION STORM WATER GENERAL NPDES PERMIT MSR10



INSTRUCTIONS

Coverage recipients under Mississippi's Large Construction Storm Water General Permit may temporarily suspend required weekly inspections of erosion and sediment controls and monthly record keeping by submission of this form. Inspections may be suspended only when land disturbing activities have ceased, no further land disturbing activities are planned for a period of at least six (6) months, the site is stable with no active erosion, and vegetative cover has been established (see ACT9, S-1). The coverage recipient is responsible for all permit conditions during the suspension period and nothing in this condition shall limit the rights of MDEQ to take enforcement or other actions against the coverage recipient. Once land disturbing activities resume MDEQ must be notified and all inspections and record keeping required by the permit must also resume. Color photographs, representative of the construction site, must be submitted with this inspection form.

COVERAGI	E RECIPIENT INFORMATI	ION
COVERAGE RECIPIENT CONTACT PERSON:		
COMPANY NAME:		
STREET OR P.O. BOX:		
CITY:		
PHONE # (INCLUDE AREA CODE):	E-MAIL:	
PRO	DJECT INFORMATION	
CONSTRUCTION STORM WATER GENERAL PROJECT NAME:	ERMIT COVERAGE NUMBER: 1	MSR10
CITY:		
I certify under penalty of law that this document and all with a system designed to assure that qualified personne inquiry of the person or persons who manage the system information submitted is, to the best of my knowledge a penalties for submitting false information, including the that: land disturbing activities have ceased, no furth months, the site is stable with no active erosion, and	el properly gathered and evaluated the n, or those persons directly responsible and belief, true, accurate and complete possibility of fine and imprisonmenter land disturbing activities are plant.	te information submitted. Based on my ble for gathering the information, the te. I am aware that there are significant at for knowing violations. I further certify anned for a period of at least six (6)
Signature (must be signed by coverage recipient)	D	ate Signed
Printed Name	Ti	itle
Please submit this form to: Chief, Environmenta MS Department of B	al Permits Division Environmental Quality, Office of Pollutio	on Control

P.O. Box 2261

Jackson, Mississippi 39225

Revised: 12/10/2016

Request for Termination (RFT) of Coverage



LARGE CONSTRUCTION GENERAL PERMIT Coverage No. MSR10 __ _ _ County ____

(Fill in your Certificate of Coverage Number and County)

This form must be submitted within thirty (30) days of achieving final stabilization (see ACT10, S-1 of general permit). Failure to submit this form is a violation of permit conditions.

The signatory of this form must be the owner or operator (prime contractor) who is the current coverage recipient (rather than the project manager or environmental consultant).

(Please Print or Type)

Project Name: Physical Site Street Address (if not available, indicate nearest named road): County: Coverage Recipient Company Name: Street Address / P.O. Box: Coverage Recipient Contact Name and Position: _____ Tel. #: (____) Has another owner(s) or operator(s) assumed control over all areas of the site that have not reached final stabilization? RESIDENTIAL SUBDIVISIONS: YES. A copy of the Registration Form for Residential Lot Coverage for each lot or out parcel that has been sold and a site map, indicating which lots have been sold, are attached. NO. Coverage may not be terminated until all areas have reached final stabilization. COMMERCIAL DEVELOPMENT: YES. A copy of the site map, indicating which out-parcels have been sold, is attached. NO. Coverage may not be terminated until all areas have reached final stabilization. I certify under penalty of law that this document and all attachments were prepared under my direction or supervision in accordance with a system designed to assure that qualified personnel properly gathered and evaluated the information submitted. Based on my inquiry of the person or persons who manage the system, or those persons directly responsible for gathering the information, the information submitted is, to the best of my knowledge and belief, true, accurate and complete. I am aware that there are significant penalties for submitting false information, including the possibility of fines and imprisonment for knowing violations. I understand that by submitting this Request for Termination and receiving written confirmation, I will no longer be authorized to discharge storm water associated with construction activity under this general permit. Discharging pollutants associated with construction activity to waters of the State without proper permit coverage is a violation of state law. I

also understand that the submittal of this Request for Termination does not release an owner or operator from liability for any violations of this permit or the Clean

Signature

¹This application shall be signed according to the General Permit, ACT11, T-7 as follows:

- For a corporation, by a responsible corporate officer.
- For a partnership, by a general partner.

Water Act.

Authorized Name (Print)

- For a sole proprietorship, by the proprietor.
- For a municipal, state or other public facility, by principal executive officer, mayor, or ranking elected official.

After signing please mail to: Chief, Environmental Permits Division

MS Department of Environmental Quality, Office of Pollution Control

Telephone

P.O. Box 2261

Jackson, Mississippi 39225

Date Signed

1"=60'

Impacted Wetlands

Note:

- All Slopes to be Stabilized Within 21 Days of Placement.
- Slope Stabilization to Consist of Solid Sod or Matting and Hydroseeding
- 3) All Detention Ponds To Be Constucted First after initial Land Clearing and Used as Sedimentation Basins During Construction.
- 4) Silt Fence to be Maintained and Silt Removed When the Vertical Silt Level Reaches 1/3 of the Silt Fence.

Legend:

3 15'x15' Grouted Rip—Rap

Ditch/Swale Protection

Inlet Protection

■■■■■■ Silt Fence

Stieffel and Ating Engineers

<u>| |</u>

SHEET

PROJECT NO

STORM WATER POLLUTION PREVENTION PLAN

Vegetative buffer zones shall be maintained between land disturbing activities and perennial water bodies or planted vegetated areas. Buffer zones shall provide a minimum 150-ft buffer and shall be no less than 15 feet in width.

2) Vegetative controls shall be initiated no later than the next work day following any clearing, grading, excavating or other land disturbing activities which have temporarily or permanently ceased on any portion of the site and will not resume for a period of fourteen (14) days or more. Vegetative controls shall consist of Bermuda grass or other suitable ground cover grasses which will blend with the native vegetation and provide the desired stabilization and erosion protection. Solid sod may be used in areas prone to erosion due to isolated concentrations

3) Structural controls shall consist of silt fencing, straw bales, rip-rap and/or erosion matting or some combination thereof at all points of discharge into existing drainage systems. The controls are to be left in place and maintained for the duration of the project. Upon satisfactory stabilization of site, structural controls shall be removed along with any and all silt build-up. Structural controls are to eliminate tracking of sediment in order to prevent any damage to the downstream tributaries or water ways and/or associated wetland areas. Best management practices (BMPs) will be utilized throughout the duration of the construction of the project. Stone-stabilized construction entrances (6" thick and 50' long) will be used to prevent sediment from being tracked onto public roads with tires being washed on an as-needed basis. 4) Inspection of all disturbed areas, erosion, sediment controls and outfalls/discharge points are required after rain events that produce a discharge and at least weekly for a minimum of four (4) inspections per month. Make needed repairs within 24 hours. All accumulated sediment shall be removed from structural controls when sediment deposits reach 1/3 to 1/2 the height of the control. For sediment basins, accumulated sediment shall be removed when the capacity has been reduced by 50%. Replace non-functional silt fence. Maintain all vegetated areas to provide proper ground cover and re-grass, fertilize and mulch as needed. Any silt removed shall be disposed of in nonwetland areas.

5) Topsoil shall be stockpiled and reapplied to disturbed areas at a depth of 2 inches on 3:1 slopes and 4 inches on flatter slopes with an admixture of commercial grade 13-13-13 fertilizer.

6) Heavy equipment use shall be avoided in re-grassed areas. If compaction cannot be avoided, the top 4 inches of the soil bed shall be tilled/scarified before re-vegetation. Any necessary fertilizer or other soil amendments shall be added during the tilling process. 7) Steep slopes that cannot be avoided shall have silt fences for all down slope boundaries (and for those side slope boundaries deemed appropriate by individual site conditions) with the exception of those areas incorporating sediment basins with a calculated volume of run-off from a 2-yr, 24-hr storm or 3,600 cubic feet of storage per acre drained as per the Erosion Control & Drainage Plan. Silt fencing shall be installed at the downstream boundaries of the proposed project to protect areas that are to remain undisturbed.

8) The following measures shall be implemented to maintain an acceptable TMDL and to prevent fecal coliform and/or pathogens from escaping the project site: a) all storm drain inlets that could potentially receive storm water from construction activities shall be protected by surrounding with silt fence until final stabilization (70% min.) has been achieved; b) the lower orifice in the outfall structure shall be temporarily plugged until the completion of the construction of the project, c) all sedimentation basin outfalls to have triple layers of silt fence installed and d) all wastewater shall centralized collection and treatment.

9) Maintenance of site and all erosion controls will be the Contractor's responsibility during construction and the Home Owner's Association (HOA) post construction with the Municipality having perpetual right of access via easements for emergency purposes.

SEQUENCE OF CONSTRUCTION ACTIVITIES:

 Silt fencing structural controls to be installed prior to any land disturbing activities taking place. Construct construction entrance/exit(s).

Construct sedimentation/detention basin(s) with appropriate grassing and/or rip-rap. 4) Rough grade site, construct diversions and drainage ways, stockpile topsoil and install silt fence around stockpile, install utilities, culverts

and inlets with associated silt fencing. Install vegetative controls.

Construct roadways, drives, parking and buildings. Perform final grading, grassing and landscaping operations.

8) After site is stabilized, remove all temporary measures and any excess sedimentation from basins.

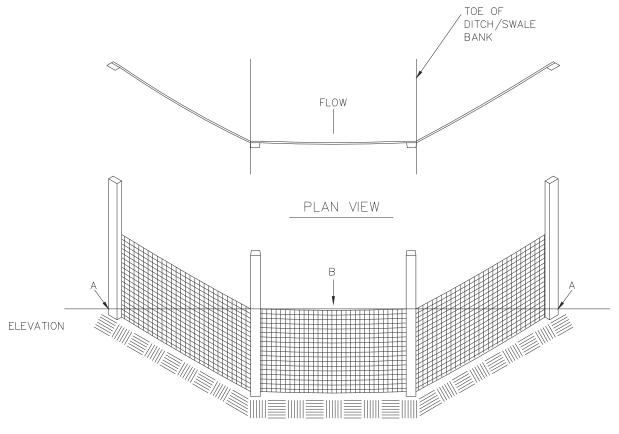
HOUSEKEEPING PRACTICES: All equipment maintenance and repair shall be done off-site. The site is to be cleaned of trash and construction debris on a weekly basis so as to prevent the spreading of such onto adjacent properties. Paints, solvents, fertilizers, and any other potentially toxic materials shall not be stored on site. Portable sanitary facilities will be provided for construction workers. A designated pit area is required near construction entrance(s) for concrete truck wash-out. Site shall be inspected weekly for spills and leaks. Any spills or leaks detected will be immediately cleaned with a dry absorbent material and absorbent oil socks shall be placed around any adjacent drainage inlets. Where sediment has been tracked-out from the site onto paved roads, sidewalks, or other paved areas outside the site, remove deposited sediment "immediately" by the end of the next workday. Remove the track-out by sweeping, shoveling, or vacuuming these surfaces, or by similarly effective means of sediment removal. Upon completion of construction, excessive sedimentation and/or pollutants shall be removed from roadways and sedimentation basins. Emergency spill kit and telephone shall be available for use for site. Any spills in danger of migrating off-site shall be immediately reported to the National Response Center at (800) 424-8802.

POST CONSTRUCTION/STORM WATER MANAGEMENT MEASURES: The individual lot/site protection plan consists of the installation of sedimentation/detention basin(s), silt fencing, straw bales and/or other erosion/siltation control measures in a continuous band across the downhill side of all disturbed areas including areas adjacent to streets. Under no circumstances will silt laden run-off be allowed to escape the site. Additionally, these requirements are to be an integral part of any sales contracts and recorded covenants for the development. Sedimentation/detention basin(s) are to be thoroughly cleaned of excess sediment after construction. Grassing and/or rip-rap will be placed at concentrated storm water discharge points to prevent erosion from high run-off velocities.

TRAINING DOCUMENTATION: Training records shall include employee's name, worker identification number, date of training, contents of training, an indication whether it was initial or refresher training and the employee's signature acknowledging that training was received. All personnel training associated with this general permit shall be documented on the Employee Training Log Form (see MDEQ Storm Water Permit/LCNOI section in Contract Documents). Completed forms and supporting training documentation shall be maintained on-site with the SWPPP and made available to MDEQ personnel for inspection upon request.

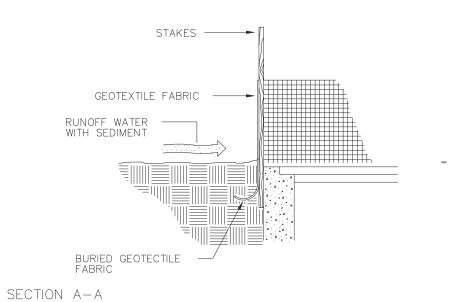
TRAINING REQUIREMENTS: A program shall developed and implemented for initial and periodic refresher training of personnel that are responsible for implementing and/or complying with the requirements of this permit. Initial training for all personnel that are responsible for implementing and/or complying with the requirements of this permit shall be performed within twelve (12) months of issuance of coverage or recoverage under this permit. Newly hired employees responsible for implementing and/or complying with the requirements of this permit shall receive initial training prior to performing such responsibilities. All employees responsible for implementing and/or complying with the requirements of this permit shall receive refresher training by December 31st of each calendar year. Training shall at a minimum address, but not be limited to, the following elements:


- (1) SWPPP goals and plan components including: (A) Housekeeping and pollution prevention requirements
- (B) Spill prevention and response procedures
- C) Identification and elimination of non-allowable, non-storm water discharges
- D) Installation, maintenance and inspection of erosion and sediment controls for construction activities E) Installation, maintenance and inspection of BMPs for post-construction storm water
- (2) Procedures for monitoring compliance with non-numeric and numeric limitations (3) Recordkeeping, reporting and record retention (3 years min.) requirements (includes understanding the records filing system and
- being able to produce the required permit documentation during an MDEQ on-site inspection) (4) Release reporting and non-compliance notification and reporting requirements
- (5) Applicable standard requirements



POINTS A SHOULD BE HIGHER THAN POINT B

SILT FENCE DITCH/SWALE PROTECTION

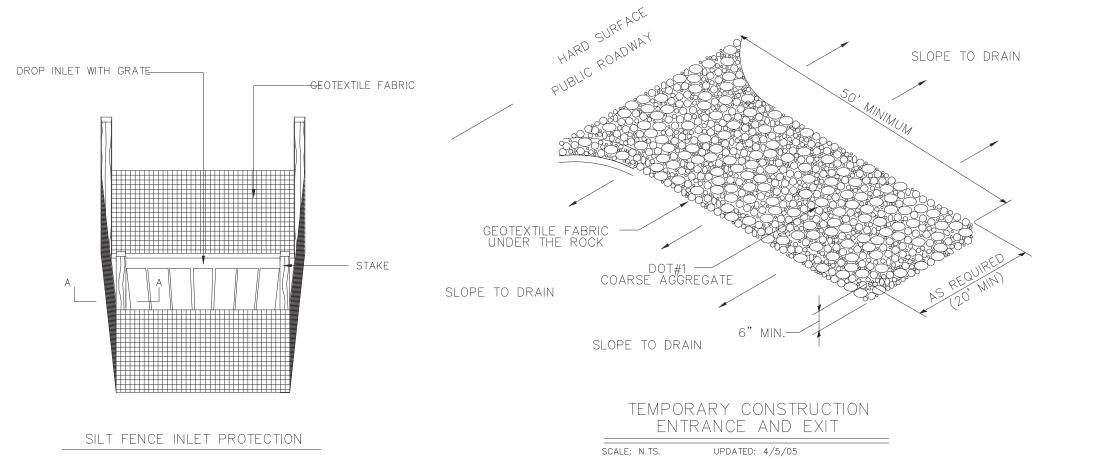


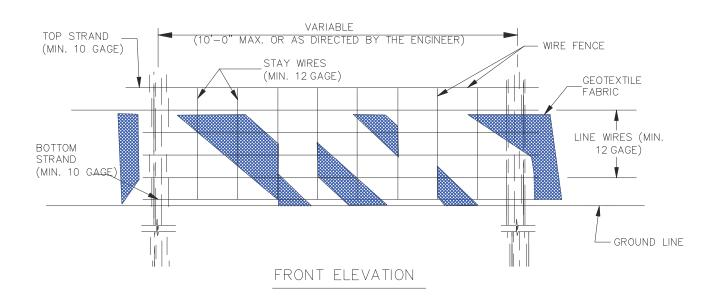


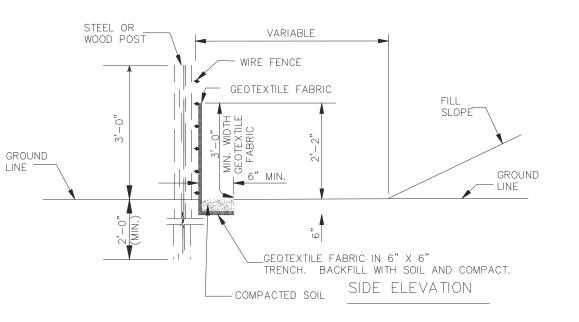


MIN. DISTANCES FOR EROSION CHECKS

(%)







TEMPORARY SILT FENCING

GENERAL NOTES:

- 1. EROSION CONTROL SEQUENCE SHALL BE AS FOLLOWS: (A.) SILT FENCING TO PROTECT EXISTING WETLANDS SHALL BE INSTALLED
- (B.) DETENTION POND TO BE CONSTRUCTED (C.) SILT FENCING AND HAY BALES TO BE INSTALLED AROUND ALL DRAINAGE STRUCTURES (D.) APPROPRIATE EROSION CONTROL STEPS TAKEN TO STABILIZE SIDE SLOPES AND SWALES (E.) ALL DISTURBED AREAS TO BE GRASSED EXCEPT WHERE SODDING IS REQUIRED
- 2. CONTRACTOR SHALL BE RESPONSIBLE FOR THE IMPLEMENTATION OF ALL EROSION CONTROL MEASURES IN ACCORDANCE TO THE WETLANDS PERMIT NUMBER - SAM-2011-1271-TMC , AND THE D.E.Q. (SWPP) PERMIT NUMBER ---- "SEE CONTRACT DOCUMENTS FOR COPIES OF PERMITS"
- 3. CONTRACTOR SHALL INSPECT THE INSTALLED EROSION CONTROL ITEMS AT LEAST ONCE EVERY SEVEN-CALENDAR DAYS AND PROVIDE ANY MAINTENANCE REQUIRED TO PREVENT EROSION AND ADVERSE IMPACTS TO RECEIVING STREAMS
- 4. ENTIRE SITE SHALL BE CLEARED AND GRUBBED UNLESS OTHERWISE NOTED, HOWEVER SPECIAL CARE SHOULD BE TAKEN TO PROTECT ANY ORNAMENTAL TREES THAT COULD REMAIN WITH—IN THIS PROJECT.

SILT FENCE NOTES:

- WIRE SHALL BE MINIMUM OF 32" IN WIDTH AND SHALL HAVE A MINIMUM OF 6 LINE WIRES WITH 12" STAY SPACING.
- 2. GEOTEXTILE FABRIC SHALL BE A MINIMUM OF 36" IN WIDTH AND SHALL BE FASTENED ADEQUATELY TO THE WIRE AS DIRECTED BY THE ENGINEER.
- 3. STEEL POST SHALL BE 5'-0" IN HEIGHT AND OF THE SELF-FASTENER ANGLE STEEL TYPE. WOOD POST SHALL BE A MINIMUM OF 5'-0" IN HEIGHT AND 3" OR MORE IN DIAMETER.
- WIRE FENCE SHALL BE FASTENED TO WOODEN POST WITH NOT LESS THAN 9 GAGE WIRE STAPLES 1" LONG
- 4. GEOTEXTILE FABRIC MEETING THE TYPE II MATERIAL REQUIREMENTS AND INSTALLED ACCORDING TO SPECIFICATIONS MAY BE USED WITHOUT WIRE FENCE. 5. SILT FENCE TO BE MAINTAINED AND SILT REMOVED WHEN THE VERTICAL SILT LEVEL
- REACHES 1/3 OF THE SILT FENCE HEIGHT

PROJECT N

and

S

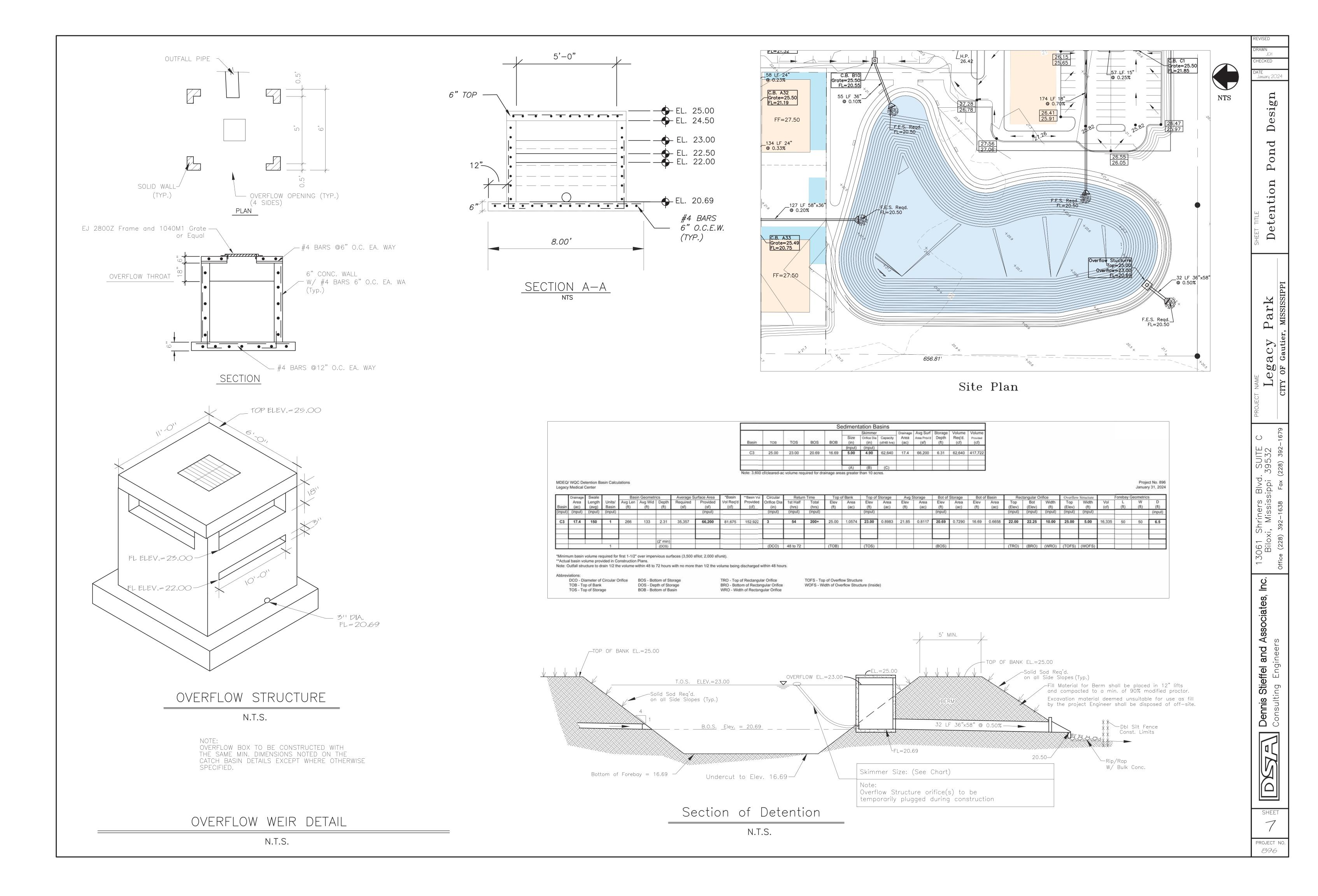
SHEET



Inc.

Associates, and Stieffel (ing Engi

SHEET PROJECT NO. 896



FOR OPC USE ONLY	
AI NO	
PLA NO.	_

INFORMATION REGARDING PROPOSED WASTEWATER PROJECTS TO: THE MISSISSIPPI OFFICE OF POLLUTION CONTROL

The <u>ATM Holdings</u>	s, LLC			
(Insert Name of Body Ma	king Application, i.e	e., Individual, Corporat	ion, Municipal	ity, etc.)
whose mailing address is	419 East Beach Dr	rive, Ocean Springs	, MS,	39564 ,
	(Street and Number		(State)	(Zip)
whose responsible official	is <u>Dr. Satjit Ac</u>	llakha ,	Membe	r
•	(Name)		(Title))
and whose phone number	is <u>(228) 282-0977 (</u>	cell),		
Herewith submits for comprepared by	sideration of the O	PC plans, specification	ns, and other r	necessary data
Dennis Stieffel & Associa (Engineer or Firm)	tes, P.A., Inc.			
Dennis Stieffel				
(Firm's Project Contact Po	erson, if applicable)			
13061 Shriners Blvd., Ste	C			
(Mailing Address)				
Biloxi, MS 39532				
(City, State, Zip)				
(228) 392-1638 / (228) 86 (Phone Number)	60-8161 (cell)			
(Filone Number)				
who is hereby authorized the construction of <u>2,800</u> system.				
(Clearly Describe Project:	New System, Modi	fication, Extension, Re	habilitation, T	reatment, etc.)
to serve <u>Legacy Medic</u>				
	(Subdivision, Plan	it, School, Other)		
located at <u>northeast cor</u>				
(Approximate I	Location, Including	Section Township, and	Kange)	
in or near the City of	Gautier in	the County of	Jackson	, State of

Mississippi, as required by the regulations of the OPC and herewith make application to the OPC for the approval of this project. We understand through the regulations of the OPC that this approval is required prior to the initiation of construction activities.
Upon construction, these facilities will be owned and maintained by City of Gautier
(Name of Utility Company, Municipality, Owner, Developer, etc.)

NOTE: IF THIS PROJECT DOES NOT ADD ANY NEW CONNECTIONS OR ADDITIONAL FLOWS TO THE COLLECTION SYSTEM, YOU MAY OMIT SECTIONS A. THROUGH E. BELOW.

(Street and Number)

Gautier

(City)

MS

(State)

39553

(Zip)

A. EXISTING SEWAGE COLLECTION SYSTEM

whose mailing address is P.O. Box 670

1.	The facilities collecting the sewage from this proposed project are owned by	
	City of Gautier	
	(Utility Company, Municipality, etc.)	
2.	Number of connections existing are	
2		
3.	The length of sanitary sewers existing are	
4.	The number of existing lift stations are	

5. Additional facilities that collect sewage from this proposed project, i.e. a regional wastewater authority, are owned by <u>Jackson County Utility Authority (JCUA)</u>.

B. CERTIFICATION(S) FROM COLLECTION ENTITIES

The official(s) responsible for the wastewater collection facilities denoted in Section A. above, that will serve the proposed project, do hereby certify that we agree to transport the wastewater flows generated from the proposed project. We also hereby certify that we have determined that our collection system(s) have the capacity available to transport properly the wastewater flows generated from the proposed project.

Signature	Signature	
	Executive Director	
Title	Title	
City of Gautier	Jackson County Utility Authority	
Entity	Entity	

C .	EXIS	TING SEWAGE TREATMENT WORKS				
	1.	The facilities responsible for treatment of the sewage from this proposed project are owned by <u>Jackson County Utility Authority (JCUA)</u> .				
		(Utility Company, Municipality, etc.)				
	2.	The OPC Permit Number for this wastewater facility is <u>MS 0045446 (NPDES)</u> .				
	3.	The capacity for this wastewater treatment facility is				
	4.	The treatment type of this wastewater facility is <u>Aerated Lagoon/Constructed Wetlands</u> . (Activated Sludge, Aerated Lagoon, etc.)				
	5.	The present population served by treatment facility is40,000 +/				
	6.	The operator in charge will be <u>Brian Davis</u> , who is a Class <u>III</u> wastewater operator, holding certificate number <u>6321-III</u> .				
D.	CERT	FIFICATION FROM WASTEWATER TREATMENT ENTITY				
Signat Execu	ure tive Di	rector hty Utility Authority				
E.	DD∆I	POSED PROJECT DETAILS				
L.		e ultimate population to be served by this proposed project is $(9)(3.0) = 27$.				
	2. The	e number of connections to be added are				
	3. Per	capita discharge75 gpcd: Infiltration 0 gpcd. (Estimate, if unknown)				
	4. Are	ea Served in Acres 20 Design Population Per Acre $(27/20) = 1.4$.				
	5. The	e area water is supplied by City of Gautier				
		(Name and Address of Water Utility)				

6. Proposed Sewage Pumping Stations

			Influent Flow (gpm)	
Location or Number	Units Served	Pump Capacity (gpm)	Avg.	Peak
None	0	0	0	0

F. ADDITIONAL CLEARANCES

PEF	PPROVAL OF THIS PROJECT SHALL NOT BE GRANTED UNTIL ALL THE MDEQ RMITS, COVERAGES, AND APPROVALS DENOTED BELOW ARE SFACTORILY ADDRESSED.
1.	The total area of ground disturbance by clearing, grading, and excavating tutilities, roadways, lots, etc. is <u>20</u> acres.
2.	For construction projects disturbing five or more acres, have you applied to MDF or an MDEQ approved local authority for construction storm water permit coverage.
	¥ Yes □ Not applicable If not applicable, why?
NOTE:	IF YOU ARE DISTURBING MORE THAN ONE ACRE BUT LESS THAN FIVE ACRES AFTER MARCH 10, 2003, YOU MUST FOLLOW THE REQUIREMENTS OF MDEQ'S SMALL CONSTRUCTION STORM WATER GENERAL PERMIT. ALSO, AFTER MARCH 10, 2003, IF YOU ARE IN AN AREA THAT HAS AN MDEQ APPROVED LOCAL AUTHORITY YOU MUST APPLY FOR APPROVAL FOR 1-5 ACRE CONSTRUCTION PROJECTS. SOME LOCAL AUTHORITIES MAY REQUIRE APPROVAL FOR DISTURBANCE LESS THAN ONE ACRE.
3.	Have determinations/authorizations been received from the Corps of Engineer regarding the need for a Section 404 Permit, General Permit or Nationwide Permit for stream or intermittent drain crossings, stream re-routing, or for placing material into wetlands?
	☐ Yes

G. ADDITIONAL CERTIFICATIONS

We hereby certify that we are the applicants for this project, that we are familiar with the
information contained in this form, and that, to the best of our knowledge and belief, such
information is true, complete, and accurate.
Signature of Responsible Official for Body Making Application
Signature of Responsibile Official for Body (Making Application
Dr. Satjit Adlakha, Member, ATM Holdings, LLC
Printed Name and Title of Above
Timed Name and Time of Moove
I hereby certify that the engineering documents for this project were prepared by myself or under
my direct supervision, that I am familiar with the information contained in this form, and that, to the
best of my knowledge and belief, such information is true, complete, and accurate.
A section for the complete, and accurate.
a) elum × tutos
Signature of Engineer Registered Under Mississippi Laws
AND SED PROFESSO IN
Dennis Stieffel, P.E. #11420
Typed Name and Registration Number
0 11420
ZZZ Z Z Z Z Z Z Z Z Z Z Z Z Z Z Z Z Z
The OF MISS
(Seal)
THE APPLICANTS AGREE THAT NO CHANGES IN OR DEVIATION FROM THE
PLANS AND SPECIFICATIONS APPROVED BY THE OPC WILL BE MADE EXCEPT
WITH THE PRIOR CONSENT AND APPROVAL OF THE OPC.
COMMENTS: